

Remote Sensing Tools for Environmental Innovation



ioannis Manakos



Centre for Research and Technology Hellas Information Technologies Institute Visual Analytics, Virtual & Augmented Reality Laboratory

#### Supported by



dimitrios Tzovaras nikolaos Grammalidis zisis Petrou stefanos Vrochidis,

Chemical processes and Energy Resources Institute spyros Voutetakis chrysovalantou Ziogou vasileios Mezaris ioannis Tsampoulatidis damianos Galanopoulos

ioannis Kompatsiaris



Institute for Research and Technology Thessaly

thomas Bartzanas constantinos Kittas nikolaos Katsoulas

I.RE.TE.TH.





Environmental Innovation





Environmental Innovation





2 out of 41 | 🥏 RS Tools for Environmental Innovation 😚 21.10.14 | CERTH - JRC Technical Meeting, GR | 🗣 imanakos@iti.gr





- \* Environmental innovations are
- organizational implementations and changes focusing on the environment,
- with implications for companies' products, manufacturing processes and marketing, with different degrees of novelty.
- 1. They can be merely incremental improvements that intensify the performance of something that already exists, or
- 2. radical ones that promote something completely unprecedented, where the main objective is to reduce the company's environmental impacts.

In addition, environmental innovation has a bilateral relationship with the level of proactive environmental management adopted by companies.



\* Fernanda Dias Angelo, Charbel Jose Chiappetta Jabbour, Simone Vasconcellos Galina, (2012) "Environmental innovation: in search of a meaning", World Journal of Entrepreneurship, Management and Sustainable Development, Vol. 8 Iss: 2/3, pp.113 - 121





## Environmental Innovation (EU & citizen)



- EcoAP
- Any form of innovation aiming at significant and demonstrable progress towards the goal of **sustainable development**.
- This can be achieved either **by reducing the environmental impact** or achieving **a more efficient and responsible use of resources**.

ECO-Innovation Action Plan, European Commission, Environment



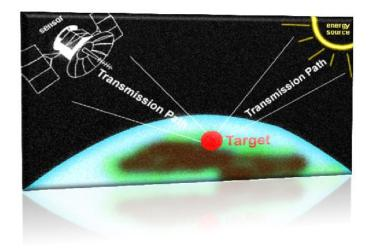
- The term "environmental innovation" is used in similar contexts to "eco-innovation"
- It is the development of products and processes that contribute to sustainable development, applying the commercial application of knowledge to elicit direct or indirect ecological improvements.
- This includes a range of related ideas, from environmentally friendly technological advances to socially acceptable innovative paths towards sustainability.





### Remote Sensing Tools





#### Remote Sensing Tools

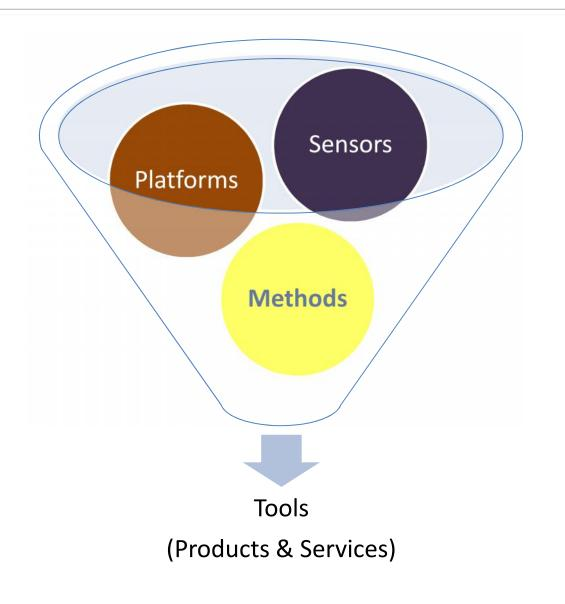


5 out of 41 | 🥏 RS Tools for Environmental Innovation 😚 21.10.14 | CERTH - JRC Technical Meeting, GR | 🗣 imanakos@iti.gr



## Remote Sensing Tools (technology)










## Remote Sensing Tools (products & application sectors)



Maps Models' input parameters Scenaria validation

## for

Earth Sciences Life Sciences Security Energy Environment Climate Change Food Security Capacity Building other sectors ....








What may be delivered by or with the support of the "eye from the sky":

- Land cover, land use information
- Land cover changes, time series analysis, actual status in relation with existing management maps & plans
- Inland water bodies distribution, connectivity, status
- Landscape formations and natural surface structures (rocks and faults, peaks and valleys)





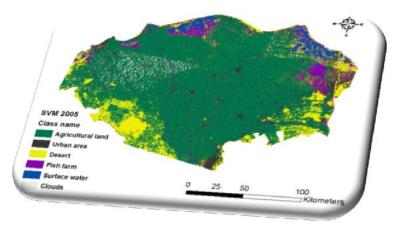


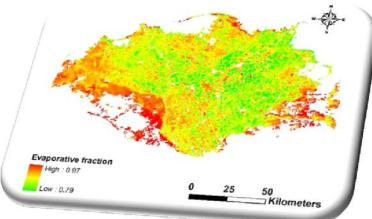


What may be delivered by or with the support of the "eye from the sky":

- Vegetation cover extent
- Delineation of adequate cultivation zones for productive plants
- Status of the vegetation cover and yield estimation
- Rock, soil features and pattern recognition
- Surface humidity and evapotranspiration regime

Evapotranspiration in the Nile Delta










What may be delivered by or with the support of the "eye from the sky":

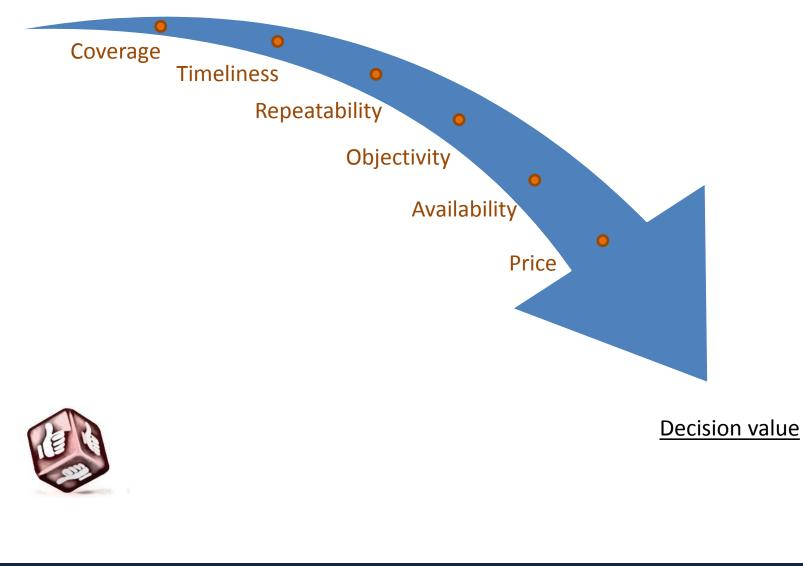
- Sea wave heights' maps
- Time Series maps
- Prevention and Monitoring of disastrous events
- Best route design
- + atmosphere features information: e.g.
  Weather Atmosphere condition information, Registration of sudden extreme events, etc.













CERTH acknowledges international developments





# CERTH acknowledges international developments







#### Framework conditions CERTH acknowledges international developments





#### <u>Trends</u>

Various resolutions Different sensors Diverse classification schemes

Multi-modal & -source data Process automation Web downstream services Tailor made solutions

Pan-European layers Variables for earth system monitoring

Free data policy

#### Assets or Issues

- Multiple applications
- International coordination
- Product validation
- Mission continuity
- Engagement of member states
- Research
- Standardization, Harmonization
- INSPIRE Directive: Key step to ensure compatibility among spatial data infrastructures
- CORINE Land Cover





## Operational European mapping and monitoring services



CERTH acknowledges international developments



CORINE Land Cover & Land Cover Change products - EEA CLC for 1990, 2000, 2006 CLC2012 under production 39 EU countries currently involved Comparable nomenclature, MMU Enhanced semi-automatic mapping Accuracy ≥85% for CLC & CLCC

GMES Initial Operation Land Pan – European layers (2011 – 2014) - Pan-European global component (biophysical variables) (EU JRC) - Pan-European LC, LCC, and LC characteristics (EEA) - Local high resolution information on specific areas of interest (EEA) - In-situ data, including access to a reference data building on INSPIRE architecture and useful for several Copernicus services (EEA)





### Operational European mapping and monitoring services CERTH acknowledges international developments





European Urban Atlas Pan-European LULC data for Large Urban Zones Urban Atlas for 2006, 2012 Urban Atlas 2012: 695 Large Urban Zones | EU28 cities with population > 50,000 | 17 urban classes (MMU 0.25 ha), 10 rural (1 ha)

European Forest Monitoring JRC European Forest Data Centre products GMES Service Element Forest Monitoring Sentinel-2 expected to boost forest monitoring





#### Operational European mapping and monitoring services CERTH acknowledges international developments





Sentinel 1 – SAR imaging - All weather, day/night applications, interferometry x 2 satellites, 693 km, Dawn dusk orbit

Sentinel 2 – Multi-spectral imaging - Land applications: urban, forest, agriculture,.. Continuity of Landsat, SPOT x 2 satellites, 786 km, LTDN 10:30 am

Sentinel 3 – Ocean and global land monitoring Wideswath ocean color, vegetation, sea/land surface temperature, altimetry x 2 satellites, 814 km, LTDN 10:00 am

Sentinel 4 – Geostationary atmospheric - Atmospheric composition monitoring, trans- boundary pollution

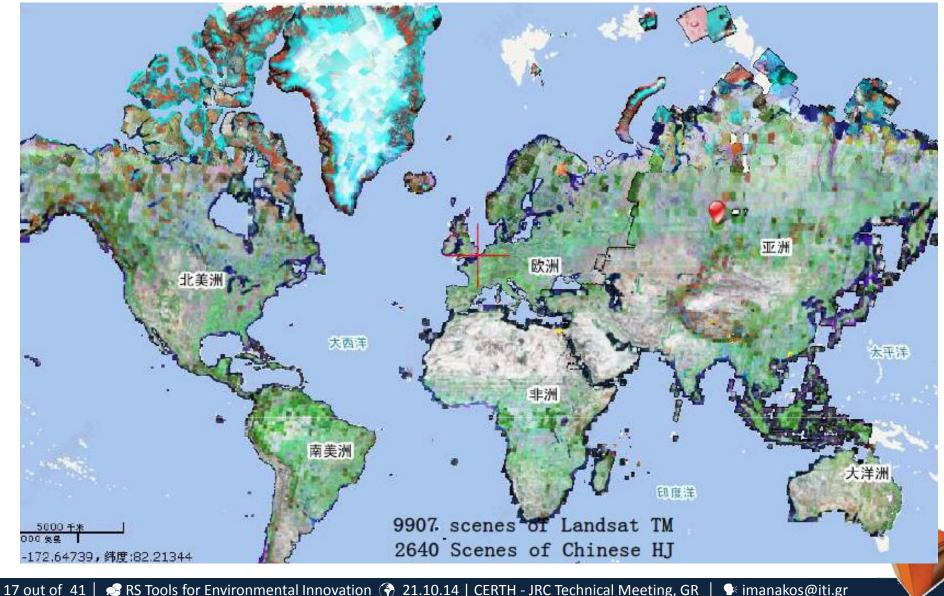
Sentinel 5 – Low-orbit atmospheric, Atmospheric composition monitoring



#### Operational global mapping and monitoring services CERTH acknowledges international developments



[Credit: Prof Chen Jun, ISPRS Chairman, Director of the National Geomatics Center of China, Leader of the GEO Task SB-02 C1]



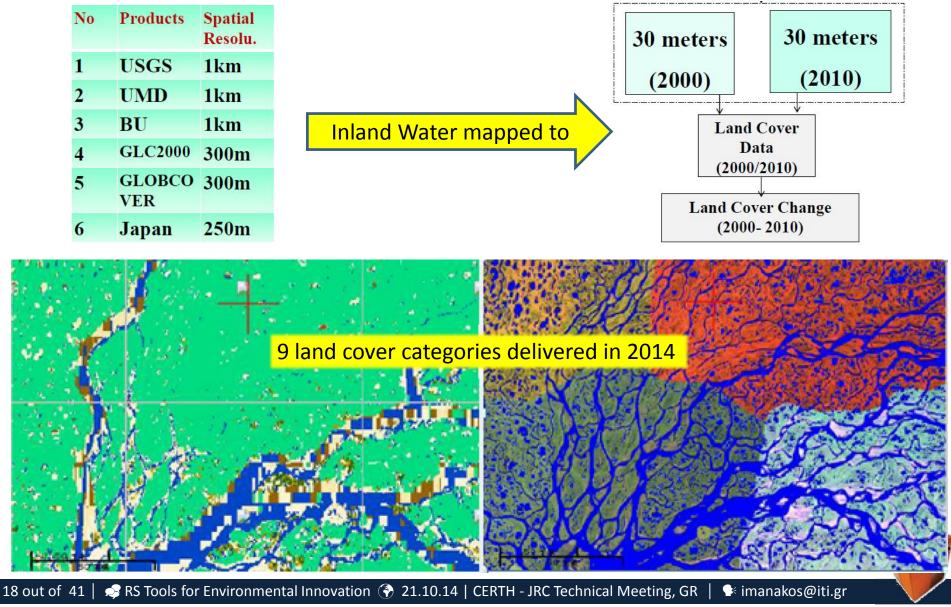


## Operational global mapping and monitoring services

CERTH acknowledges international developments



[Credit: Prof Chen Jun, ISPRS Chairman, Director of the National Geomatics Center of China, Leader of the GEO Task SB-02 C1]







#### classification methods

• Hyperspectral data:

Support and Relevance Vector Machines highly effective and robust

• VHR data:

classifiers using both spatial + spectral information

• Trends in automatic classification:

semi-supervised learning, active learning, and domain adaptation in case of limited training samples

• Optical–SAR synergies:

Random Forests efficient in combining multi-sensor data

• VHR Optical:

Object-oriented rule-based classifier using spectral, spatial, and texture features







#### change detection

• Algebra methods:

Image differencing, ratioing, regression, change vector analysis

• Transformation-based:

PCA, Iteratively-Reweighted Multivariate Alteration Detection, curvelets

• Classification-based:

Post-classification comparison, Multi-temporal Spectral Mixture Analysis

• Time series analysis:

Trajectory analysis, Time series segmentation







#### Land Information System Austria (LISA)

- Objective: Achieve consensus on LC base, apply cutting-edge science, & provide cost-efficiency
- Object-Orientated Data Model, LC & LU distinct data models, 13 LC & 6 LU classes, accuracy 95.5% LC, 88% LU, 97% change/no change
- LISA represents the minimum requirements of local, provincial, and federal authorities

#### Digital Land Cover Model for Germany (DLM-DE)

- Motivation: Requirement of higher resolution LC maps than the CLC, high consistency, data reuse
- RapidEye & DMC data, existing ATKIS data
- Products for years 2006, 2009, 2012, 2015, 2018







#### LC/LU in United Kingdom

- UK national LC products: 1990 (LCMGB), 2000 (LCM2000), 2007 (LCM2007)
- Landsat data, from pixel- (1990) to object-based (2000, 2007) classification, 80– 90% accuracy
- Next UK LCM will be closely integrated with Copernicus LMCS

#### LC/LU in the Netherlands

- Four databases related to LC at national scale
- LGN6 database (2007/2008): 39 classes, Landsat & IRS-P6 data, Accuracy ~85% for crops
- Independent of CLC, harmonization is not straightforward

#### LC/LU mapping in Eastern European Countries

- FAO Land Cover Classification System taxonomy
- Countries: Albania, Azerbaijan, Bulgaria, Moldova, Romania
- Mainly Landsat data
- Result harmonization will be required, might be overcome by the wide adoption of LCCS







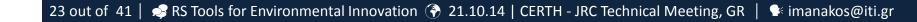
#### Crop type and grassland mapping

- •Objective: Identification of trends and threats on agricultural production
- •Multi-scale analysis of seasonal time series data, NDVI, seasonality indices, OA 86% (5 classes)
- •HR-MR data combination proved efficient SAR data promising alternatives

#### Assessment of Mediterranean areas prone to land degradation

- •Low resolution AVHRR data, Spectral mixture analysis
- •Green Vegetation Fraction index linearly correlated with vegetation cover in warm areas









#### Biophysical variable extraction

- Inversion of radiative transfer models (e.g. PROSAIL) to retrieve vegetation properties
- Ratio & orthogonal vegetation indices, mainly from red & NIR bands
- Retrievable properties: Chlorophyll, Nitrogen, fAPAR, Leaf Area Index, Canopy water

#### Changes in Ecosystem Services

- Relating provisioning and regulating ESS with land transformations
- Landsat time series, spectral mixture analysis, linear regression modelling
- Spider diagram for visualization

#### > Carbon stock estimation for REDD+ (Reducing emissions from deforestation and forest degradation)

- RS derived Above Ground Biomass as proxy
- X-, C-, and L-band SAR & RapidEye data, Matched Filtering for AGB estimation
- TerraSAR-X & RapidEye using multiple MF fractions the most accurate results







BioMA software portal | eHabitat | Agri4Cast - ImageServer | Digital Observatory for Protected Areas (DOPA) | Environmental Marine Information System | European Alien Species Information Network | European Forest Fire Information System - current situation map |European Soil Data Centre - Maps | Farm Advisory System | Flood forecasts - European Flood Alerting System | Forest Cover Maps |Fraction of Absorbed Photosynthetically Active Radiation | Global Burnt Area 2000-2007 | Global Disaster Alert and Coordination System | Global Flood Detection System | Global Land Cover (GLC2000) |iMAP |JRC water portal | Map viewer European Drought Observatory Map viewer - European Soil Data Centre Map | Radiation Transfer Model Intercomparison | Soil data and information |Tree species habitat suitability map - under climate change | World Atlas of Desertification .....





## CERTH participates in international developments





CERTH participates in international developments

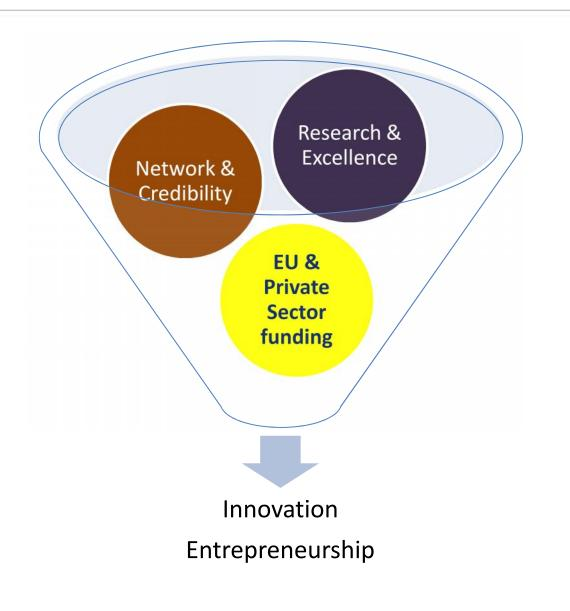


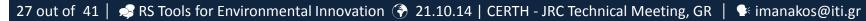




## CERTH participates in international developments










CERTH participates in international developments Network & Credibility





First joint Workshop of the EARSeL Special Interest Group on Land Use & Land Cover and the NASA LCLUC Program on "Frontiers in Earth Observation for Land System Science"















CERTH participates in international developments Research & Excellence



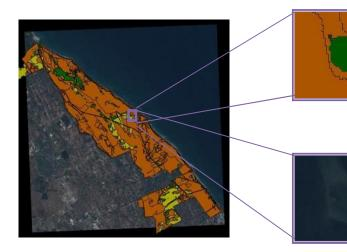


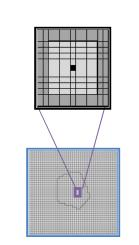


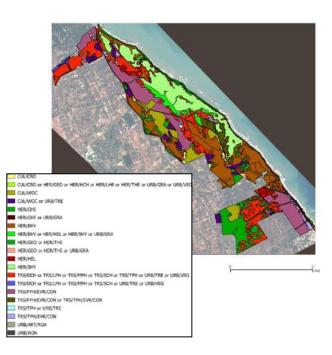


#### Earth Observation data analysis for habitat and biodiversity monitoring

- Harmonization of the Land Cover Classification System (LCCS) with the General Habitat Categories
- Habitat mapping
  - Use of Dempster–Shafer theory
    - to handle uncertainty in expert rules
    - to handle missing data allowing multiple classes
  - Use of fuzzy logic
    - To handle noise afflicted data
    - To handle inaccurate expert rule







- Estimation of vegetation height through 2D texture analysis as a surrogate for LIDAR
- Extraction of biodiversity indicators & change detection







Multi-sensor early warning systems: FIRESENSE (Fire Detection and Management

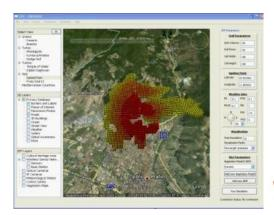
through a Multi-Sensor Network for the Protection of Cultural Heritage Areas from the

Risk of Fire and Extreme Weather Conditions, FP7-ENV-2009-1-244088-FIRESENSE)

- Research on:
  - Fire/smoke detection from optical and IR cameras,
  - Fusion of information from additional sensors (e.g. wireless temperature sensors)
  - Fire propagation estimation using vegetation and fuel modeling from satellite images.
  - Tested in Greece, Turkey, Italy and Tunisia.











#### Tools for education and training of Fire volunteers (including vegetation mapping)

Open protocols and tools for the edUcation and Training of voLuntary organisations in

the field of Civil Protection, against nAtural Disasters (forest fires) in Greece and

Bulgaria

(INTERREG IV OUTLAND, European Territorial Cooperation Programme Greece-Bulgaria

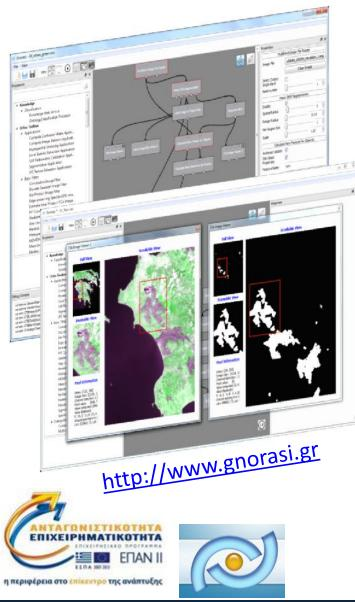
#### 2007-2013)

- Development of an interactive platform for the operational support and training of Volunteer Groups of Civil Protection Services.
- Uses Mobile (Android) and Web technologies, Fire Simulations and Shortest path routing calculation.
- The system can also be used for collaborative vegetation mapping of areas (crowd-sourcing) and can be extended for other applications.









## GNORASI : Knowledge and processing algorithms for remote sensing data


#### An Open Source Integrated Information System for Automation and Systematic Interpretation of Remotely Sensed Data

- Knowledge-based object classification using ontologies and fuzzy reasoning

- Preprocessing tools for efficient noise and distortion removal, data transformation and full georeferencing.
- Visual and data enhancement tools, including digital filters, color compositing, pansharpening and others.
- Supervised classification techniques.
- Principal Components Analysis.
- Segment-based classification whereby pixels are grouped into segments based on homogenous spectral similarity.
- Support for creating and editing different types of use case scenarios such as: Burnt/Flooded Area Detection, Urban Green Spaces, Leakage Recognition and contamination in aquatic systems, Detection of urban sprawl, Agricultural crop types

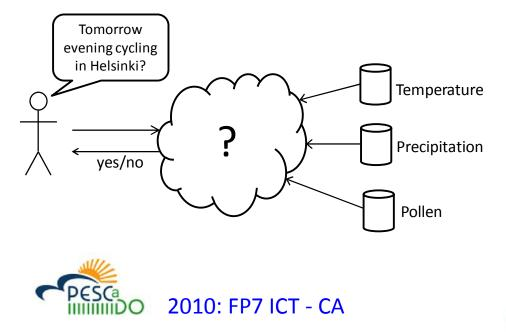


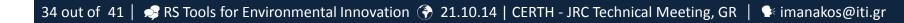




**PESCaDO**: Environmental Service Configuration and Delivery Orchestration

- Citizens are increasingly aware of the influence of **air quality** and **meteorological conditions** on the **quality of their life.**
- They need personalized, supportive and comprehensive information







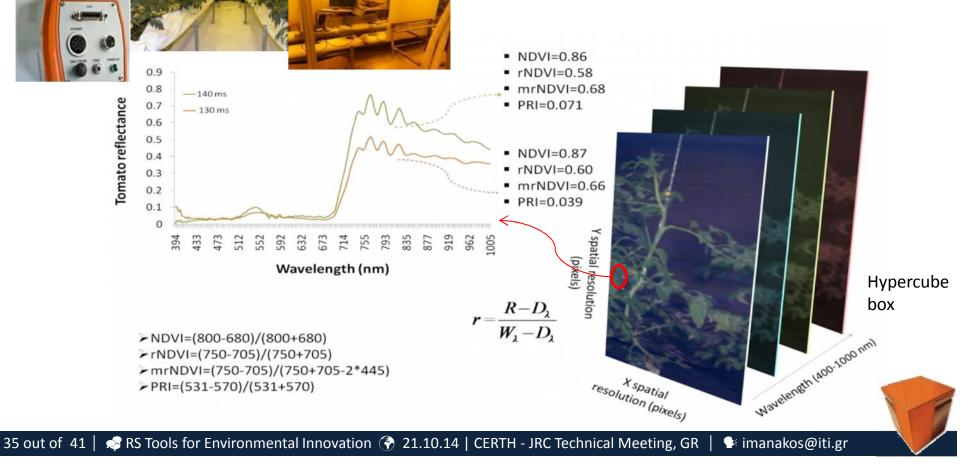


#### A Hyperspectral Imaging System for Plant Water Stress Detection

Scient. Resp. Constantinos Kittas, Prof. Un. Of Thessaly

Main Reseachers: Dr. Thomas Bartzanas, Senior Researcher, CERTH / IRETETH Dr. Nikos Katsoulas, Ass. Prof. Un. Of Thessaly

#### Funded under the GSRT project GreenSense, Aristeia

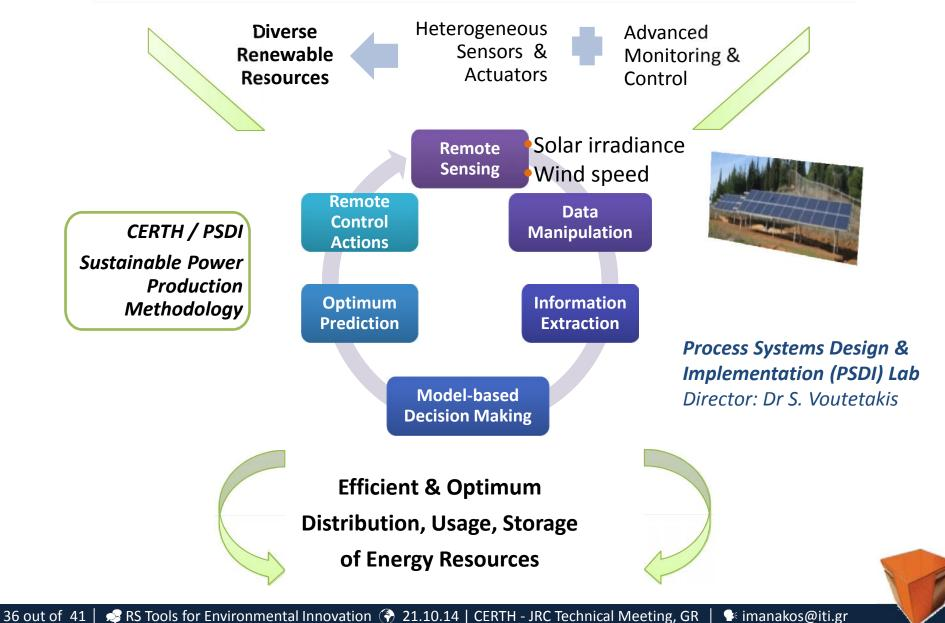


# rs

## CERTH participates in international developments

Remote Monitoring & Control Tools for Sustainable Production







Services





#### Remote Sensing Tools for Environmental Innovation





37 out of 41 | 🥩 RS Tools for Environmental Innovation 💮 21.10.14 | CERTH - JRC Technical Meeting, GR | 🗣 imanakos@iti.gr



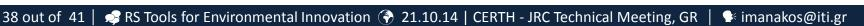
# Incorporation of the practices in downstreaming services is the moto

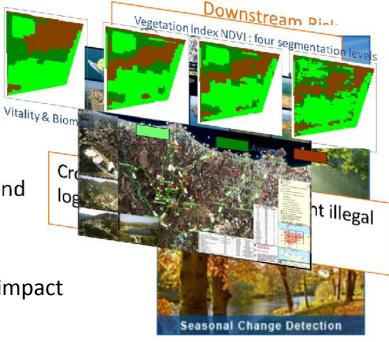



#### Services for

- the EEA, ESA
- Regional and local authorities
- SMEs' added value products
- Other users

- Environmental monitoring
- Impact analysis
- Cost benefit analysis
- Scenaria testing
- Risk analysis
- Mitigation measures design and implementation
- Warning signals issuance
- Post-exploitation design and impact monitoring
- Tourism promotion
- Precision farming practices incorporation into the cultivation management
- Capacity maximization
- Promotion of environmental sensitivity and protection
- etc.....











- Change Detection & Times Series Analysis
- Very high resolution and SAR image fusion
- Mapping using latest active learning techniques
- Building up micro to macro level relationships

(reflectance vs. physicochemical features)

- Modeling for life & earth
- Quantification of errors and uncertainty handling
- Applications fields: Environment, Climate Change,

Food Security, Energy, Capacity Building/ Training,

Health, Security





## imaging life - planning the future applications support in CERTH-ITI



**Biodiversity Habitats** Life services Health Land Cover & Land Use Geo services Agriculture Forestry Modelling & Simulation IT services **Feature Extraction** Uncertainty handling

& training/capacity building at various levels

Maps Reports Scenaria

Consultancy Advice Guidance

Networking Funds raising


International Regional National Local











On behalf of my colleagues and with appreciation for your attention

At your disposal for questions/ clarifications

ioannis Manakos, CERTH-ITI imanakos@iti.gr



rs

tech

www.iti.gr